



India Meteorological Department

## PRESS RELEASE – 2

Time of issue: 1245 hours IST

Dated: 21 November, 2022

Sub: Depression over southwest Bay of Bengal

Yesterday's depression over southwest and adjoining southeast Bay of Bengal (BoB) moved nearly northwestwards and lay centred at 0830 hours IST of today, the 21<sup>st</sup> November, 2022 over the southwest BoB near latitude 12.1° N and longitude 84.0° E, about 520 km northeast of Jaffna (Sri Lanka), 470 km east-northeast of Karaikal, 550 km southeast of Machilipatnam and 420 km east-southeast of Chennai.

It is likely to move northwestwards till 21<sup>st</sup> November evening and then west-northwestwards maintaining the intensity of depression till mid-night. Thereafter, it would continue to move west-northwestwards towards south Andhra Pradesh-North Tamilnadu-Puducherry coasts and weaken gradually into a well-marked low pressure area around 22<sup>nd</sup> morning.

### Warnings:

### (i) Rainfall (warning graphics enclosed)

- Light to moderate rainfall at many places with isolated heavy rainfall is very likely over North Tamilnadu-Puducherry and south coastal Andhra Pradesh & adjoining Rayalaseema on 21<sup>st</sup> and 22<sup>nd</sup> November and light to moderate rainfall at a few places over North coastal Andhra Pradesh during the same period.
- Light to moderate rainfall at many places is likely over North Tamil Nadu-Puducherry, South Coastal Andhra Pradesh and Rayalseema on 23<sup>rd</sup> November.

### (ii) Wind warning:

- Squally wind speed reaching 45-55 kmph gusting to 65 kmph is likely to prevail over Southwest and adjoining Westcentral Bay of Bengal and along & off Andhra Pradesh, Tamil Nadu, Puducherry and Sri Lanka coasts till 22<sup>nd</sup> November morning and decrease gradually thereafter.
- Squally weather with wind speed reaching 40-45 kmph gusting to 55 kmph is likely to prevail over Gulf of Mannar on 21<sup>st</sup> & 22<sup>nd</sup> November.

### (iii) Sea condition

- Sea condition will be rough to very rough over Southwest and adjoining Westcentral Bay of Bengal and along & off Andhra Pradesh, Tamil Nadu, Puducherry, Sri Lanka coasts till 22<sup>nd</sup> November morning and improve gradually thereafter.
- Sea condition will be rough over Gulf of Mannar on 21<sup>st</sup> & 22<sup>nd</sup> November and improve gradually thereafter.

Contact: Cyclone Warning Division, Office of the Director General of Meteorology, India Meteorological Department, Ministry of Earth Sciences.

Phone: (91) 11-24652484, FAX: (91) 11-24643128, 24623220, E-mail:cwdhq2008@gmail.com, Website: rsmcnewdelhi.imd.gov.in Spatial rainfall distribution: Isolated: <25%, A few: 26-50%, Many: 51-75%, Most: 76-100%

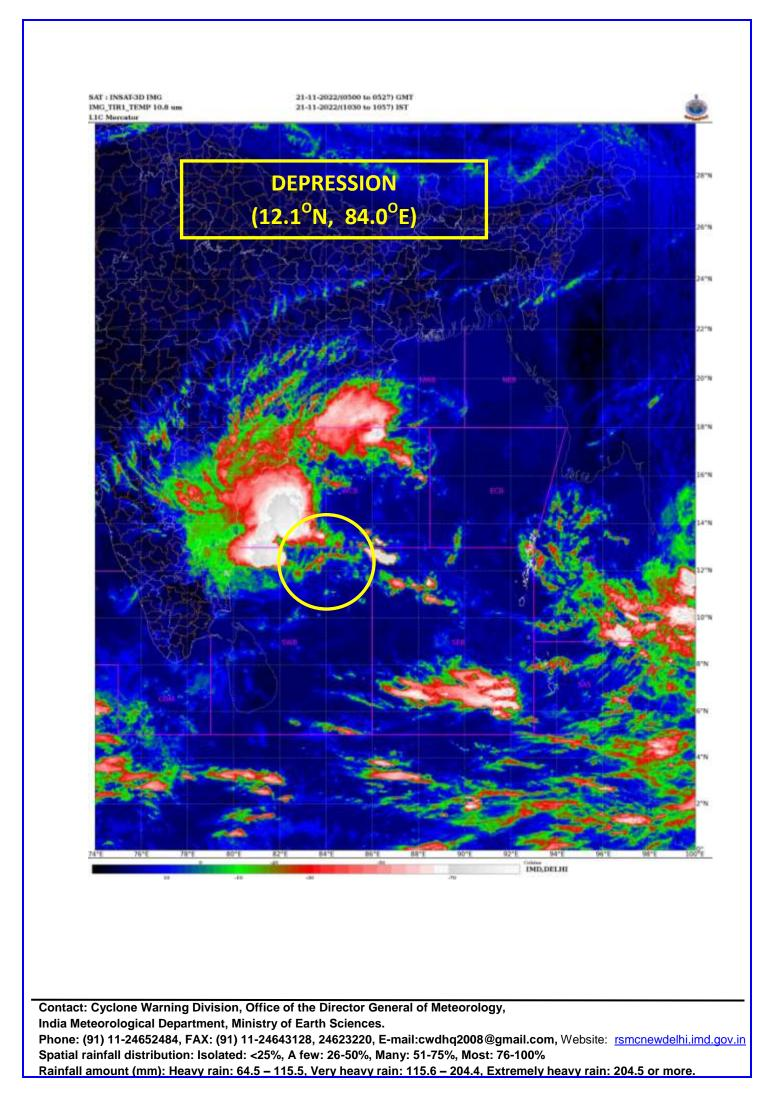
Rainfall amount (mm): Heavy rain: 64.5 – 115.5, Very heavy rain: 115.6 – 204.4, Extremely heavy rain: 204.5 or more.

#### (iv) Fishermen Warning

**Fishermen are advised not to venture into** Southwest and adjoining Westcentral Bay of Bengal, Gulf of Mannar and along & off Andhra Pradesh, Tamil Nadu, Puducherry, Sri Lanka coasts till 22<sup>nd</sup> November

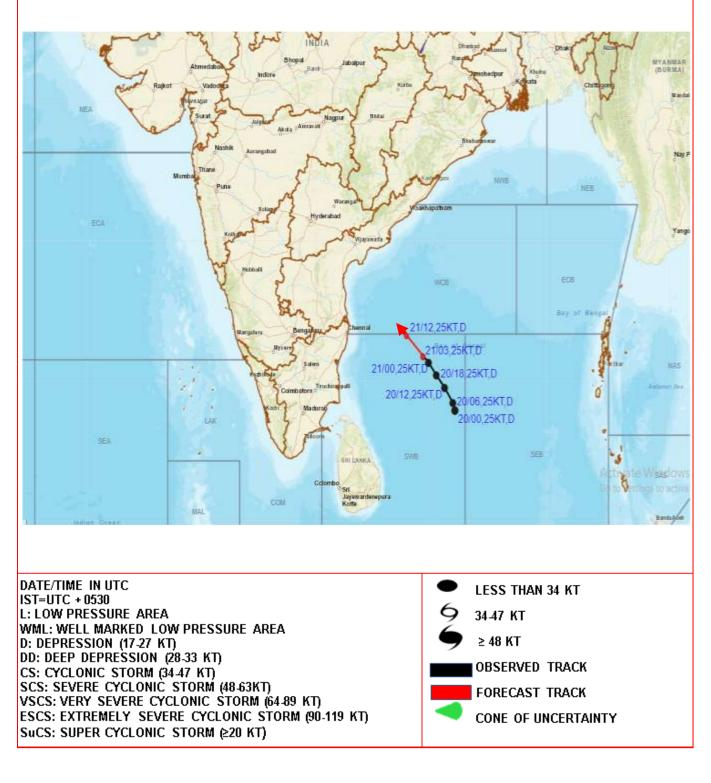
The system is under continuous surveillance and concerned state governments are being informed regularly. For updates kindly visit www.rsmcnewdelhi.imd.gov.in and www.mausam.imd.gov.in

Contact: Cyclone Warning Division, Office of the Director General of Meteorology, India Meteorological Department, Ministry of Earth Sciences. Phone: (91) 11-24652484, FAX: (91) 11-24643128, 24623220, E-mail:cwdhq2008@gmail.com, Website: <u>rsmcnewdelhi.imd.gov.in</u> Spatial rainfall distribution: Isolated: <25%, A few: 26-50%, Many: 51-75%, Most: 76-100% Rainfall amount (mm): Heavy rain: 64.5 – 115.5, Very heavy rain: 115.6 – 204.4, Extremely heavy rain: 204.5 or more.

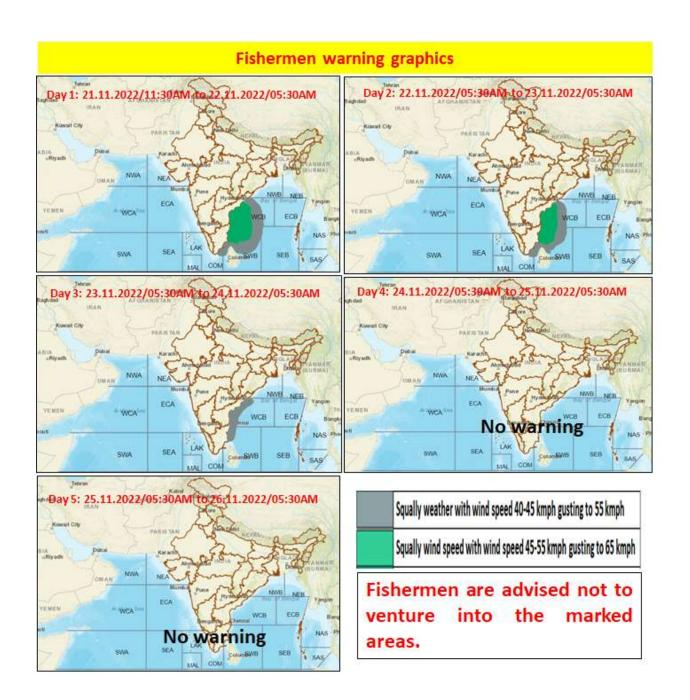




# OBSERVED AND FORECAST TRACK OF DEPRESSION OVER SOUTHWEST BAY OF BENGAL BASED ON 0300 UTC OF 21ST NOVEMBER, 2022



Contact: Cyclone Warning Division, Office of the Director General of Meteorology, India Meteorological Department, Ministry of Earth Sciences. Phone: (91) 11-24652484, FAX: (91) 11-24643128, 24623220, E-mail:cwdhq2008@gmail.com, Website: <u>rsmcnewdelhi.imd.gov.in</u> Spatial rainfall distribution: Isolated: <25%, A few: 26-50%, Many: 51-75%, Most: 76-100% Rainfall amount (mm): Heavy rain: 64.5 – 115.5, Very heavy rain: 115.6 – 204.4, Extremely heavy rain: 204.5 or more.



Contact: Cyclone Warning Division, Office of the Director General of Meteorology, India Meteorological Department, Ministry of Earth Sciences. Phone: (91) 11-24652484, FAX: (91) 11-24643128, 24623220, E-mail:cwdhq2008@gmail.com, Website: <u>rsmcnewdelhi.imd.gov.in</u> Spatial rainfall distribution: Isolated: <25%, A few: 26-50%, Many: 51-75%, Most: 76-100% Rainfall amount (mm): Heavy rain: 64.5 – 115.5, Very heavy rain: 115.6 – 204.4, Extremely heavy rain: 204.5 or more.

